#### DEPARTMENT OF COMMUNITY DEVELOPMENT SERVICES



Planning Division

#### memorandum

**TO:** Urbana Plan Commission

**FROM:** Rebecca Bird, Planner II

**DATE:** October 12, 2012

SUBJECT: Plan Case 2185-M-12: 906, 908, and 910 W Church Street; 701, 703, 705, and 707 N

Lincoln Avenue; and 903, 905, 907, and 909 W Hill Street; A request by Howard Wakeland on behalf of Advantage Properties, LLC to rezone 11 parcels totaling approximately 1.82 acres from R-2, Single-Family Residential Zoning District to B-3U,

General Business University Zoning District.

#### **Introduction and Background**

Howard Wakeland, on behalf of Advantage Properties, LLC, has submitted an application to rezone a block of properties bounded by Hill Street to the north, Lincoln Avenue to the east and Church Street to the south from R-2, Single-Family Residential Zoning District to B-3U, General Business University Zoning District. The block is comprised of 11 parcels, located at 906, 908, and 910 W Church Street; 701, 703, 705, and 707 N Lincoln Avenue; and 903, 905, 907, and 909 W Hill Street. Seven of the lots contain single-family houses and four are undeveloped. The 11 parcels total approximately 1.82 acres.

Section XI-7.A of the Urbana Zoning Ordinance allows an application to be submitted by the owner of more than 50% of the property involved. The applicant owns 9 of the 11 parcels in the application, which constitute more than 50% of the property involved. 703 North Lincoln Avenue and 903 West Hill Street are single-family homes which are not owned by the applicant. County records indicate 903 West Hill is owner-occupied and 703 North Lincoln is a rental house. The owners of these properties have received multiple notices of the proposed rezoning.

Pursuant to the Urbana Zoning Ordinance, the Plan Commission may either recommend approval or denial of the proposed rezoning request to City Council for final action.

#### **Related Plan Cases**

In May 2008, the applicant submitted a similar rezoning application (Plan Case 2068-M-08) involving nine of the eleven properties that are part of the current application. The Plan Commission held a public hearing on May 22, 2008. Minutes from that public hearing are attached herein as Exhibit F. The petition was withdrawn by the applicant subsequent to the public hearing.

The applicant indicates that he has subsequently contacted the remaining property owners in the block

numerous times to discuss potential purchase or agreement to rezone but has been unsuccessful. In response to discussion at the May 22, 2008 public hearing, the applicant has also been in discussion with a potential user should the property be rezoned. In 2012, the City of Urbana rezoned the property to the south from IN (Industrial) to IN-1 (Light Industrial/Office) in Plan Case 2167-M-12.

#### Adjacent Land Uses, Zoning, and Comprehensive Plan Designations

The subject properties front on Church and Hill Streets and Lincoln Avenue. All of the 11 properties included in the application are currently zoned single-family residential. Directly north of the subject properties on Lincoln Avenue, zoned B-1, Neighborhood Business, is a commercial building with a Family Video store, medical supply and office use. The block further north contains an apartment building and a vacant nursing home. Directly south of the subject properties is an Illinois American Water Co. water treatment plant zoned Light Industrial/Office. There are single-family homes directly across Lincoln Avenue from the subject property, and across Lincoln Avenue from the water treatment plant is the western edge of the Carle Hospital campus.

Following is a summary of zoning, existing land uses and Comprehensive Plan future land use designations for the subject site and surrounding property. Exhibits A, B and C further illustrate this.

Location	Zoning	<b>Existing Land Use</b>	Comprehensive Plan Future Land Use
Site	R-2, Single-Family Res.	Single-family homes Undeveloped lots	Community Business
North	B-1, Neighborhood Business	Family Video, Medical Supply, Office	Community Business
	R-2, Single-Family Res.	Single-family homes	Ŷ
South	IN-1, Light Industrial	Undeveloped lot owned by Illinois American Water	Community Business
_	R-2, Single-Family Res.	Single-family homes	Residential
East	MIC, Medical Institutional Campus	Carle Campus	Institutional
West	R-2, Single-Family Res.	Single-family homes	Residential

#### **Comprehensive Plan**

The 2005 Urbana Comprehensive Plan identifies the future land use for the subject site as well as the surrounding property as "Community Business." The Comprehensive Plan defines "Community Business" as follows:

Community Business centers are designed to serve the overall community as well as the immediate neighborhood but are less intense than regional commercial centers. Located along principal arterial routes or at major intersections. Community Business centers contain a variety of business and service uses at scales and intensities that make them generally compatible with surrounding neighborhoods. Encourage planned-unit developments to create a

variety of uses, and to transition intensities to adjoining neighborhoods. Design facilities to permit pedestrian, bicycle, and transit access as well as automobile traffic.

Future Land Use Map No. 3 of the 2005 Comprehensive Plan includes the following notation for the properties on the west side of the Lincoln Avenue corridor between University Avenue and King Park: "Promote community business that can serve University population and immediate neighborhood."

Rezoning the subject properties to B-3U would be generally consistent with the future land use designation in the Comprehensive Plan. The following Comprehensive Plan Goals and Objectives also pertain to the rezoning:

#### Goal 15.0 Encourage compact, contiguous and sustainable growth patterns.

**Objectives** 

18.1 Plan for new growth and development to be contiguous to existing development where possible in order to avoid "leapfrog" developments.

#### Goal 17.0 Minimize incompatible land uses.

**Objectives** 

- 17.1 Establish logical locations for land use types and mixes, minimizing potentially incompatible interfaces, such as industrial uses near residential areas.
- 17.2 Where land use incompatibilities exist, promote development and design controls to minimize concerns.

#### Goal 18.0 Promote infill development.

**Objectives** 

18.2Promote the redevelopment of underutilized property using techniques such as tax increment financing, redevelopment loans/grants, enterprise zone benefits, marketing strategies, zoning incentives, etc.

### Goal 25.0 Create additional commercial area to strengthen the city's tax base and service base.

**Objectives** 

- 25.2 Promote new commercial areas that are convenient to existing and future neighborhoods.
- 25.4 Find new locations for commercial uses and enhance existing locations so Urbana residents can fulfill their commercial and service needs locally.

#### Discussion

The properties to be rezoned are generally located in the 700 block of N. Lincoln Avenue, west of N. Lincoln Avenue between Hill Street and Church Street. Eleven properties comprise the block where the rezoning is proposed, of which the petitioner owns nine. Of the remaining two properties, one fronts on Hill Street (903 W. Hill St.) and is owner-occupied. The other fronts on Lincoln Avenue (703 N. Lincoln Ave.) and appears to have family members of the owner residing in it. Since receiving the rezoning application, staff has sent three letters to the owners and residents of both these properties asking for them to contact the City, but has not yet received a response.

The subject properties are currently zoned R-2, Single-Family Residential, which is intended to provide areas for single-family detached dwellings at a low density. The subject properties were platted in 1947 (as J. Templeton's Subdivision and Marshall's Addition) and developed with single-family homes. Four of the eleven lots are now vacant. The petitioner is proposing to rezone the subject property to B-3U. According to the Urbana Zoning Ordinance, the B-3U Zoning District is intended to "provide areas in proximity to the University of Illinois for a range of business and office uses to meet the needs of persons and businesses associated with the University. This district is also intended to provide areas for high density residential uses to insure an adequate supply of housing for persons who desire to reside near the campus. These business and residential uses may occur as mixed uses in the same structure. The development regulations in this district are intended to allow buildings which are compatible with the size and scale of the University's buildings."

To minimize the impact of commercial development on adjacent residential uses, the Urbana Zoning Ordinance requires screening or a buffer area between properties zoned R-2 and B3-U per Section VI-6. In addition, Section VIII-3 requires screening of off-street parking which directly adjoins a residential zoning district or use.

In addition to the B-3U (General Business-University) zoning district, the B-2 (Neighborhood Business – Arterial) would be consistent with the Comprehensive Plan designation for the area. However, the B-3U Zoning District is generally more flexible with respect to the range of permitted uses and the potentially the most permissive in relation to development regulations. In addition the B-3U district would be responsive to the Comprehensive Plan indication that the area should have a University focus. Both B-2 and B-3U permit single-family residences by right and would thus allow any properties that are not redeveloped to remain as is or undergo improvements as single-family homes. The following table outlines the development regulations and purposes for these districts. In addition Zoning Description Sheets that outline permitted uses can be found in Exhibit D.

Zoning District	Minimum Lot Size (In square feet unless otherwise indicated)	Minimum or Average Lot Width (In feet)	Maximum Height of Principal Structure (In feet)	Maximum FAR	Minimum OSR	Front	Required Yards (In Feet) <sup>1</sup> Side	Rear
B-3U	6,000	60	none	4.00	0.10	15	5	5

The B-3U, General Business-University District is intended to provide areas in proximity to the University of Illinois for a range of business and office uses to meet the needs of persons and businesses associated with the University. This district is also intended to provide areas for high density residential uses to insure an adequate supply of housing for persons who desire to reside near the campus. These business and residential uses may occur as mixed uses in the same structure. The development regulations in this district are intended to allow buildings which are compatible with the size and scale of the University's buildings.

B-2 6,000 60 35 <sup>3</sup> 1.50 <sup>4</sup> 0.15 15	10	15
--	----	----

The B-2 Zoning District is intended to provide areas of limited size along arterial streets in close proximity to low density residential areas for a limited range of basic commercial trade and personal services. This district is also intended to provide for areas for new high density residential uses. These business and residential uses may occur in the same structure.

Most of the properties currently zoned B-3U in the City of Urbana contain residential uses. And most of these uses are multi-family, but a few are duplex or single-family rentals. Those properties currently zoned B-3U are located immediately adjacent to or nearby the University. More specifically, these properties are located along the west side of Lincoln Avenue from Green Street north to a half-block south of University Avenue and extending west to Harvey Street. In addition, there is one parcel along Nevada Street in the campus area.

As indicated by the development regulations, the B-3U Zoning District would allow for higher intensity development than what is currently in the area. The N. Lincoln Avenue corridor, from University Avenue north to Hill Street, is a transition area. A mixed-use, office/retail development was constructed at the southwest corner of Lincoln and University Avenues a few years ago that acts as a "gateway" to the University campus. In addition, Carle is currently constructing a new hospital building and a Heart and Vascular Center and a new surface parking lot on the west side of their campus. An expansion of their emergency room is planned for the future

#### The La Salle Criteria

In the case of La Salle National Bank v. County of Cook (the "La Salle" case), the Illinois Supreme Court developed a list of factors that are paramount in evaluating the legal validity of a zoning classification for a particular property. Each of these factors will be discussed as they pertain to a comparison of the existing zoning with that proposed by the Petitioner.

1. The existing land uses and zoning of the nearby property.

This factor relates to the degree to which the existing and proposed zoning districts are compatible with existing land uses and land use regulations in the immediate area.

The existing zoning is compatible with the existing land uses. The surrounding properties contain a mix of land uses and zoning. The property to the north is zoned B-1, Neighborhood Business and is used for commercial purposes. Illinois American Water Company is located to the south and is zoned IN-1, Light Industrial/Office. There are single-family homes that are zoned R-2, Single-Family Residential to the west and across Lincoln Avenue to the east. The residential properties along the east side of Lincoln Avenue and north of Church Street are anticipated to remain as shown in the Comprehensive Plan under the current agreement between the City and Carle Hospital. This agreement would need to be altered to allow for Carle to expand north of Church Street to Hill Street.

With the new mixed-use retail/office building at the southwest corner of Lincoln and University Avenues and the intensification of the Carle Hospital Campus, Lincoln Avenue is redeveloping into a higher intensity commercial and institutional corridor, providing for development opportunities particularly along the west side. The proposed zoning is compatible with this shift and with the designation of the development patterns in the 2005 Urbana Comprehensive Plan. However, the rezoning would allow development at a much higher intensity than currently permitted, which may present a conflict with the two properties not owned by the petitioner, if they are to remain single-family residences.

2. The extent to which property values are diminished by the restrictions of the ordinance.

This is the difference in the value of the property as R-2, Single-Family Residential and the value it would have if it were rezoned to B-3U, General Business-University.

Under the current zoning, the subject properties are essentially limited to use as single-family dwellings at a low density. The proposed rezoning to B-3U would permit single-family residences by right, so the existing homes would not become non-conforming. The petitioner states that the proposed zoning change will allow the subject properties to be developed to enhance and support the expansion in the Carle Campus Plan, the proposed development of the medical corridor, and the proposed development at University and Lincoln Avenues that will serve as an entrance to the University of Illinois. In addition, the petitioner states that the proposed rezoning is consistent with the upgrading of area properties and more intensive use of property in the area that is becoming increasingly more business oriented. The proposed rezoning would allow the petitioner to redevelop the site for a broader range of uses and at a higher intensity. Therefore, the property values of the subject properties should logically increase. It is also likely that the two residential properties that are included in this application but are not owned by the petitioner would increase in value as commercial property, but could decrease in value as single family residences.

It should be noted that City Planning Division staff are not qualified as professional appraisers and that a professional appraiser has not been consulted regarding the impact of zoning on the value of the property. Therefore, any discussion pertaining to specific property values should be considered speculative.

- 3. The extent to which the ordinance promotes the health, safety, morals or general welfare of the public. (see No. 4 below)
- 4. The relative gain to the public as compared to the hardship imposed on the individual property owner.

The questions here apply to the current zoning restrictions: do the restrictions promote the public welfare in some significant way so as to offset any hardship imposed on the property owner by the restrictions?

The proposed rezoning would allow for a wider mix of uses at a higher density on the site. Allowing for a mix of both residential and commercial uses could allow development of the subject properties to transition or step down uses toward the single-family uses to the west on Hill Street Court. For instance, multi-family structures could be situated on the western portion of the subject properties to serve as a buffer from proposed commercial uses. It should be noted that if the subject properties are rezoned to B3-U, the area could be developed with any of the uses permitted and at an intensity allowed under the B-3U Zoning District.

5. The suitability of the subject property for the zoned purposes.

The issue here is whether there are certain features of the property which favor the type and intensity of uses permitted in either the current or the proposed zoning district.

The subject properties are located along Lincoln Avenue. Lincoln Avenue is a major north-south corridor in Urbana and serves as an important route from I-74 to the University of Illinois. The site is

also located in close proximity to the University-Lincoln Avenue intersection where more intensive land uses are promoted by existing zoning and land uses, and by the designated future land use of the area in the Comprehensive Plan. Redevelopment is currently occurring in the area that is intensifying the existing uses. In light of this redevelopment pattern, development of the subject properties to a higher intensity seems appropriate. However, this development could negatively impact any remaining single family residential properties on the block.

6. The length of time the property has been vacant as zoned, considered in the context of land development, in the area, in the vicinity of the subject property.

Another test of the validity of the current zoning district is whether it can be shown that the property has remained vacant for a significant period of time because of restrictions in that zoning district.

The petitioner has not claimed that the subject properties are currently vacant due to their zoning.

#### **Summary of Staff Findings**

- 1. The City of Urbana received a petition to amend the Urbana Zoning Map for the subject properties from R-2, Single-Family Residential to B-3U, General Business University.
- 2. The subject properties are generally located in the 700 block of N. Lincoln Avenue, west of N. Lincoln Avenue between Hill Street and Church Street. There are eleven properties in this block. The petitioner owns nine of the eleven properties.
- 3. The 2005 Urbana Comprehensive Plan future land use map designates the future land use of these properties as "Community Business" with a note that the area "promote community business that can serve the University population and immediate neighborhood". The proposed rezoning to the B-3U Zoning District would be generally consistent with this Comprehensive Plan designation.
- 4. The proposed rezoning would generally conform to the LaSalle Criteria.
- 5. The proposed rezoning to B-3U, General Business University would continue to allow for single-family homes to be permitted by right.

#### **Options**

The Plan Commission has the following options for recommendations to the City Council regarding Plan Case 2185-M-12:

- 1. Forward this case to City Council with a recommendation for approval of the rezoning request as presented herein; or.
- 2. Forward this case to City Council with a recommendation for approval of a portion, but not all, of the area; or.
- 3. Forward this case to City Council with a recommendation for denial of the rezoning request.

#### **Staff Recommendation**

Given that the application conforms with the Comprehensive Plan Future Land Use Map #3, that the application generally conforms with the LaSalle case criteria for rezoning, and that single-family residences are permitted by right in the B-3U zoning district, the approval of the rezoning application can be recommended on a technical basis.

As part of its consideration, the Plan Commission should also consider the practical implications of commercial development bordering the two properties not owned by the applicant. Any commercial development would have to comply with buffer yard and landscape buffer requirements, and lighting standards. In addition, while the two homes that are not owned by the applicant would be allowed by right in the B3U zoning district, they may be impacted by noise, light, traffic and other incompatibilities between single-family residential uses and commercial uses. Staff has not yet been able to speak with the owners of these two properties, so any testimony given at the public hearing will be particularly important in this regard.

Attachments: Exhibit A: Location and Existing Land Use Map

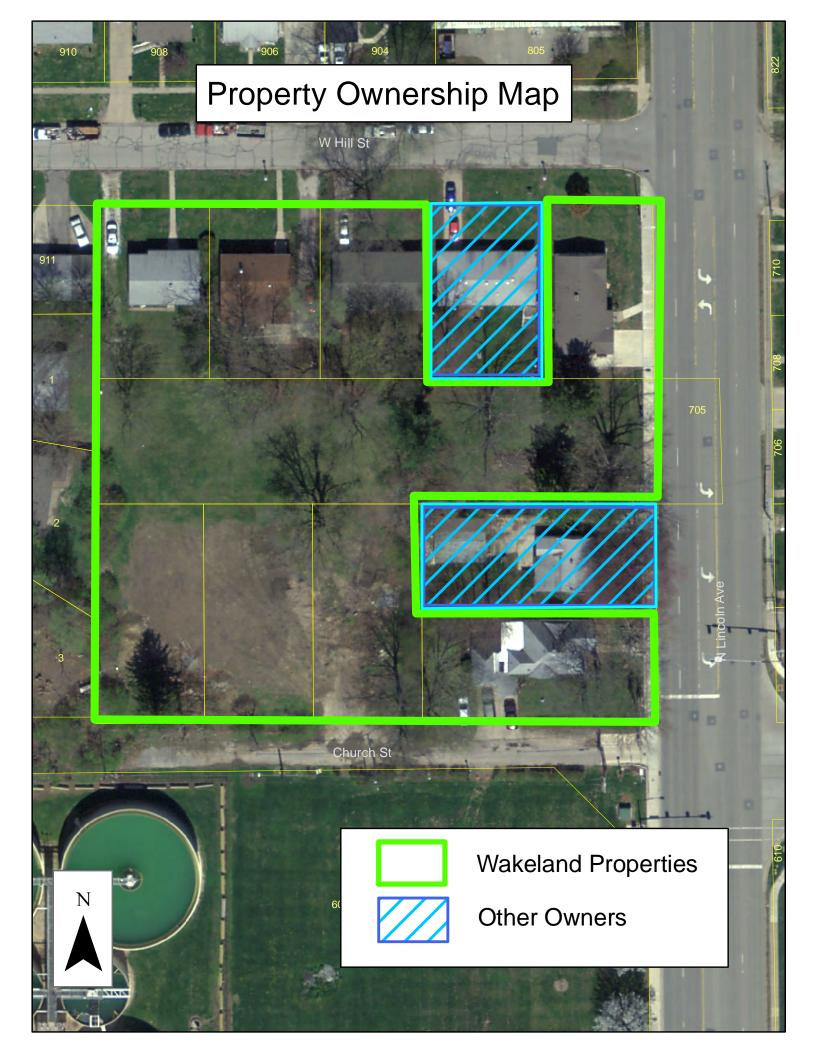
Exhibit B: Existing Zoning Map
Exhibit C: Future Land Use Map
Exhibit D: Zoning Description Sheets

Exhibit E: Petition for Zoning Map Amendment

Exhibit F: Minutes from the May 22, 2008 Plan Commission Public Hearing

CC: Howard Wakeland

Steven Wegman, Illinois American Water Co., steven, wegman@amwater.com



### **Exhibit A: Location & Land Use Map**





\*

Case: 2185-M-12

Subject: Application to rezone properties

from R1 to B3U

Location: 906, 908, 910 W Church Street;

701, 703, 705, 707 N Lincoln Avenue; and

Subject

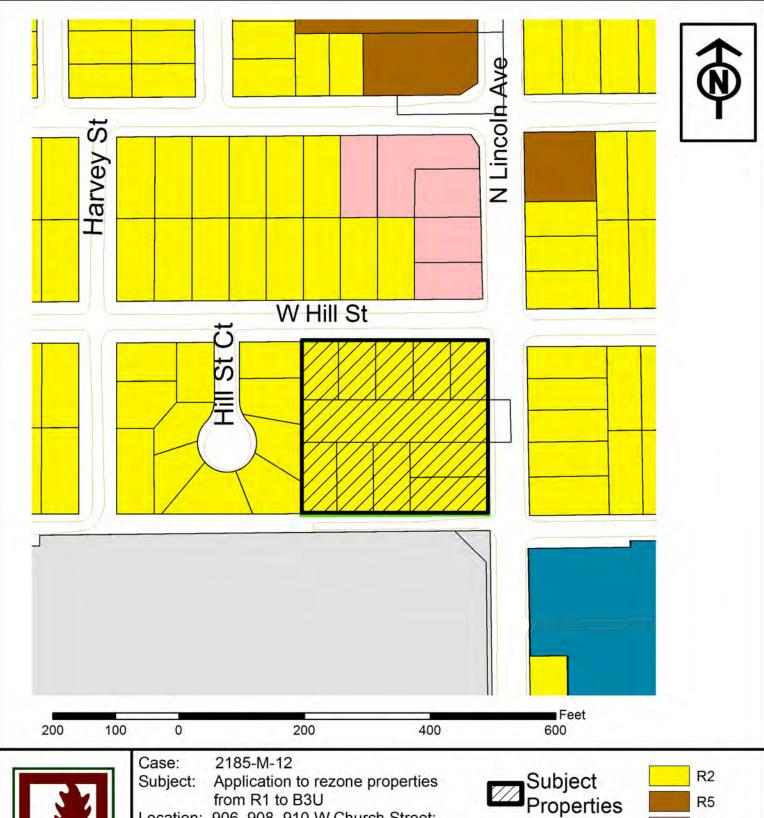
Properties

903, 905, 907, 909 W Hill Street

Petitioner: Howard Wakeland

Prepared10/9/2012 by Community Development Services - rlb

### **Exhibit B: Zoning Map**





Subject: Application to rezone properties

from R1 to B3U

Location: 906, 908, 910 W Church Street;

701, 703, 705, 707 N Lincoln Avenue; and

R5

**B1** 

MIC

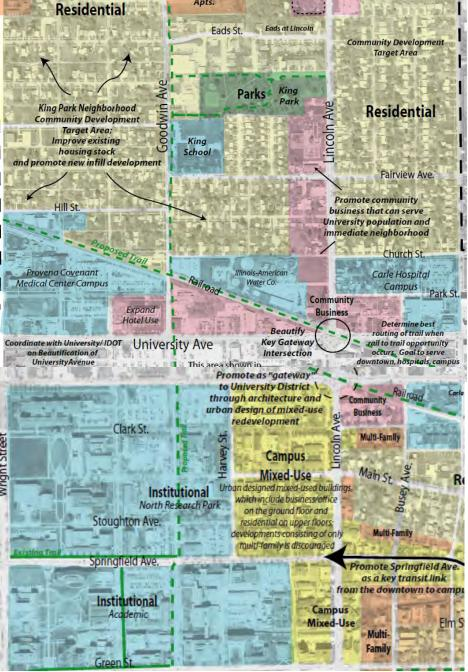
IN-1

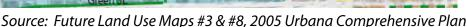
903, 905, 907, 909 W Hill Street

Petitioner: Howard Wakeland

Prepared10/9/2012 by Community Development Services - rlb

### **Exhibit C: Future Land Use Map**







Case: 2185-M-12

Subject: Application to rezone properties

from R1 to B3U

Location: 906, 908, 910 W Church Street;

701, 703, 705, 707 N Lincoln Avenue; and

903, 905, 907, 909 W Hill Street

Petitioner: Howard Wakeland

Prepared10/9/2012 by Community Development Services - rlb





# R-2 – SINGLE FAMILY RESIDENTIAL ZONING DISTRICT

#### **ZONING DESCRIPTION SHEET**

According to Section IV-2 of the Zoning Ordinance, the purpose and intent of the R-2 Zoning District is as follows:

"The *R-2, Single-Family Residential District* is intended to provide areas for single-family detached dwellings at a low density, on lots smaller than the minimum for the R-1 District. The R-2 District is also intended to provide for a limited proportion of two-family dwellings."

Following is a list of the Permitted Uses, Special Uses, Planned Unit Development Uses and Conditional Uses in the R-2 District. Permitted Uses are allowed by right. Special Uses and Planned Unit Development Uses must be approved by the City Council. Conditional Uses must be approved by the Zoning Board of Appeals.

#### **PERMITTED USES:**

**Agriculture** 

Agriculture, Cropping

**Business - Recreation** 

Country Club or Golf Course

**Public and Quasi-Public** 

Elementary, Junior High School or Senior High School

Park

Residential Dwelling, C

Dwelling, Community Living Facility, Category I

Dwelling, Single Family

Dwelling, Single Family (Extended Occupancy)

#### **SPECIAL USES:**

#### **Public and Quasi-Public**

Church, Temple or Mosque Electrical Substation Institution of an Educational or Charitable Nature Library, Museum or Gallery

#### PLANNED UNIT DEVELOPMENT USES:

#### Residential

Residential Planned Unit Development

#### **CONDITIONAL USES:**

#### **Agriculture**

Artificial Lake of One (1) or More Acres

#### <u>Business – Miscellaneous</u>

Day Care Facility (Non-Home Based)

#### **Business - Recreation**

Lodge or Private Club

#### **Public and Quasi-Public**

Municipal or Government Building

#### Residential

Bed and Breakfast, Owner Occupied

Dwelling, Community Living Facility, Category II

Dwelling, Duplex

Dwelling, Duplex (Extended Occupancy)

Dwelling, Two-Unit Common-Lot-Line

#### DEVELOPMENT REGULATIONS IN THE R-2 DISTRICT

ZONE	MIN LOT SIZE (square feet)	MIN AVERAGE WIDTH (in feet)	MAX HEIGHT (in feet)	MAX FAR	MIN OSR	MIN FRONT YARD (in feet)	MIN SIDE YARD (in feet)	MIN REAR YARD (in feet)
R-2	6,000 <sup>13</sup>	60 <sup>13</sup>	35 <sup>17</sup>	0.40	0.40	15 <sup>9</sup>	5	10

FAR= FLOOR AREA RATIO OSR= OPEN SPACE RATIO

**Footnote**<sup>9</sup> – In the R-1 District, the required front yard shall be the average depth of the existing buildings on the same block face, or 25 feet, whichever is greater, but no more than 60 feet, as required in Sec. VI-5.D.1. In the R-2, R-3, R-4, R-5, R-7, and MOR Districts, the required front yard shall be the average depth of the existing buildings on the same block face (including the subject property), or 15 feet, whichever is greater, but no more than 25 feet, as required in Sec. VI-5.D.1. (Ord. No. 9596-58, 11-20-95)(Ord. No. 9697-154) (Ord. No. 2001-03-018, 03-05-01)

**Footnote**<sup>13</sup> – In the R-2 and R-3 Districts, any lot platted and recorded after December 21, 1970, on which there is proposed to be erected or established a duplex, shall contain an area of not less than 9,000 square feet, and have an average width of not less than 80 feet. A lot platted and recorded before December 21, 1970, on which there is proposed to be erected or established a duplex, shall contain an area of not less than 6,000 square feet, and have an average width of not less than 60 feet.

**Footnote**<sup>17</sup> – Public buildings, schools, or institutions of an educational, religious, or charitable nature which are permitted in the R-2, R-3, and R-4 Districts may be erected to a height not to exceed 75 feet, if the building is set back from the building line at least one foot for each one foot of additional building height above the height limit otherwise applicable.

For more information on zoning in the City of Urbana call or visit:

City of Urbana

**Community Development Services Department** 

400 South Vine Street, Urbana, Illinois 61801 (217) 384-2440 phone / (217) 384-2367 fax www.urbanaillinois.us



## B-2 – NEIGHBORHOOD BUSINESS-ARTERIAL ZONING DISTRICT

#### **ZONING DESCRIPTION SHEET**

According to Section IV-2 of the Zoning Ordinance, the purpose and intent of the B-2 Zoning District is as follows:

"The *B-2, Neighborhood Business-Arterial District* is intended to provide areas of limited size along arterial streets in proximity to low density residential areas for a limited range of basic commercial trade and personal services. This district is also intended to provide areas for new high density residential uses. These businesses and residential uses may occur in the same structure. Due to the location of arterial streets in many residential neighborhoods where commercial and high density residential uses would not be appropriate, the B-2 District shall be limited to only those areas that have been so designated in the City's adopted Comprehensive Plan and related amendments."

**PLEASE NOTE:** In order to promote a desired mix of business and residential uses in the district, Section V-7-A requires that there be a combination of such uses on a particular zoning lot under the following circumstances:

"In the B-2 District, if the floor area of a principal structure is to be occupied by a residential use of more than three thousand (3,000) square feet, a business use shall also be established on the zoning lot. When a business use is required, the floor area devoted to the business use shall be equal to or greater than twenty-five percent (25%) of the total floor area that is occupied by the residential use on the zoning lot. When a business use is required, the use shall conform to the list of uses permitted in the B-2 District as designated in Table V-1."

Following is a list of the Permitted Uses, Special Uses, Planned Unit Development Uses and Conditional Uses in the B-2 District. Permitted Uses are allowed by right. Special Uses and Planned Unit Development Uses must be approved by the City Council. Conditional Uses must be approved by the Zoning Board of Appeals.

#### **PERMITTED USES:**

#### **Agriculture**

Garden Shop

#### **Business - Food Sales and Service**

Bakery (Less than 2,500 square feet)

Café or Deli

Confectionery Store

Convenience Store

Meat and Fish Market

Restaurant

Supermarket or Grocery Store

#### **Business - Miscellaneous**

Mail-order Business -

(10,000 square feet of gross floor area or less)

#### **Business - Personal Services**

Barber/ Beauty Shop

Dry Cleaning or Laundry Establishment

Health Club/ Fitness

Laundry and/or Dry Cleaning Pickup

Massage Therapist

Mortuary

Pet Care/ Grooming

Self-Service Laundry

Shoe Repair Shop

Tailor and Pressing Shop

#### **Business – Professional and Financial Services**

Bank, Savings and Loan Association

Check Cashing Service

Copy and Printing Service

Packaging/ Mailing Service

Professional and Business Office

#### PERMITTED USES CONTINUED:

**Business - Retail Trade** 

Appliance Sales and Service

Art and Craft Store and/or Studio

Bicycle Sales and Service

Clothing Store

Drugstore

Electronic Sales and Service

**Florist** 

Hardware Store

Heating, Ventilating, Air Conditioning Sales and

Service Jewelry Store

Music Store Pet Store

Photographic Studio and Equipment Sales and Service

Shoe Store

Sporting Goods

Stationery, Gifts or Art Supplies

Tobacconist Variety Store Video Store **Public and Quasi-Public** 

Church, Temple or Mosque

Institution of an Educational or Charitable Nature

Library, Museum or Gallery

Municipal or Government Building

Park

Police or Fire Station

Principal Use Parking Garage or Lot

Residential

Bed and Breakfast Inn

Bed and Breakfast, Owner Occupied

Boarding or Rooming House

**Dormitory** 

Dwelling, Community Living Facility, Category I,

Category II and Category III

Dwelling, Duplex

Dwelling, Duplex (Extended Occupancy)

Dwelling, Home for Adjustment

Dwelling, Loft

Dwelling, Multifamily

Dwelling, Single Family

Dwelling, Single Family (Extended Occupancy)

Dwelling, Two-Unit Common-Lot-Line

Home for the Aged Nursing Home

#### **SPECIAL USES:**

#### **Public and Quasi-Public**

**Utility Provider** 

#### **Business - Miscellaneous**

Shopping Center - Convenience

#### PLANNED UNIT DEVELOPMENT:

#### **Business - Miscellaneous**

Commercial Planned Unit Development Mixed-Use Planned Unit Development

#### **CONDITIONAL USES:**

#### Agriculture

Plant Nursery or Greenhouse

#### **Business – Food Sales and Services**

Fast-Food Restaurant

Liquor Store

#### **Business- Miscellaneous**

Day Care Facility (Non-Home Based)

Radio or TV Studio

#### **Business - Recreation**

Lodge or Private Club

Theater, Outdoor

#### incutor, cutosor

**Business – Transportation** 

Taxi Service

#### **Business – Vehicular Sales and Services**

Automobile Accessories (New)

Gasoline Station

#### **Industrial**

Bookbinding

Confectionery Products Manufacturing and Packaging

Motion Picture Production Studio

#### **Public and Quasi-Public**

**Electrical Substation** 

#### Residential

Dwelling, Multiple-Unit Common-Lot-Line

#### DEVELOPMENT REGULATIONS IN THE B-2 DISTRICT

ZONE	MIN LOT SIZE (square feet)	MIN AVERAGE WIDTH (in feet)	MAX HEIGHT (in feet)	MAX FAR	MIN OSR	MIN FRONT YARD (in feet)	MIN SIDE YARD (in feet)	MIN REAR YARD (in feet)
B-2	6,000	60	35 <sup>3</sup>	1.504	0.15	15	10	15

FAR= FLOOR AREA RATIO OSR= OPEN SPACE RATIO

**Footnote**<sup>3</sup> – In the AG, CRE, B-1, B-2, MOR and IN-1 Zoning Districts, and for residential uses in the B-3 and B-4 Districts, if the height of a building two stories or exceeds 25 feet, the minimum side and rear yards shall be increased as specified in Section VI-5.G.3 and Section VI-5.H.1, respectively. In the AG and CRE Districts, the maximum height specified in Table VI-3 shall not apply to farm buildings. However, the increased setbacks required in conjunction with additional height, as specified in Section VI-5, shall be required for all non-farm buildings.

**Footnote**<sup>4</sup> – See Section V-7.A of the Zoning Ordinance for further information about the required floor areas of residential and business uses in the B-2 Zoning District.

For more information on zoning in the City of Urbana call or visit:

#### **City of Urbana**

#### **Community Development Services Department**

400 South Vine Street, Urbana, Illinois 61801 (217) 384-2440 phone / (217) 384-2367 fax www.urbanaillinois.us



### B-3U – GENERAL BUSINESS UNIVERSITY ZONING DISTRICT

#### ZONING DESCRIPTION SHEET

According to Section IV-2 of the Zoning Ordinance, the purpose and intent of the B-3U Zoning District is as follows:

"The *B-3U*, *General Business-University District* is intended to provide areas in proximity to the University of Illinois for a range of business and office uses to meet the needs of persons and businesses associated with the University. This district is also intended to provide areas for high-density residential uses to insure an adequate supply of housing for persons who desire to reside near the campus. These business and residential uses may occur as mixed uses in the same structure. The development regulations in this district are intended to allow buildings which are compatible with the size and scale of the University's buildings."

Following is a list of the Permitted Uses, Special Uses, Planned Unit Development Uses and Conditional Uses in the B-3U District. Permitted Uses are allowed by right. Special Uses and Planned Unit Development Uses must be approved by the City Council. Conditional Uses must be approved by the Zoning Board of Appeals.

#### **PERMITTED USES:**

#### Agriculture

Feed and Grain (Sales Only)
Garden Shop
Roadside Produce Sales Stand

#### **Business - Food Sales and Services**

Bakery (Less than 2,500 square feet)
Café or Deli
Confectionery Store
Convenience Store
Fast-Food Restaurant
Liquor Store
Meat and Fish Market
Restaurant
Supermarket or Grocery Store

Tavern or Night Club

#### **Business - Miscellaneous**

Auction Sales (Non-Animal)

Contractor Shop and Show Room (Carpentry, Electrical, Exterminating, Upholstery, Sign Painting, and Other Home Improvement Shops)

Lawn Care and Landscaping Service

Mail Order Business -

(10,000 square feet of gross floor area or less)

Radio or TV Studio Wholesale Business

#### **Business - Personal Services**

Ambulance Service
Barber/ Beauty Shop
Dry Cleaning or Laundry Establishment
Health Club/ Fitness
Laundry and/or Dry Cleaning Pickup
Massage Therapist
Medical Carrier Service
Mortuary
Pet Care/ Grooming
Self-Service Laundry
Shoe Repair Shop
Tailor and Pressing Shop

#### **Business - Professional and Financial Services**

Bank/ Savings and Loan Association Check Cashing Service Copy and Printing Service Packaging/ Mailing Service Professional and Business Office Vocational. Trade or Business School

#### <u>Business – Recreation</u>

Athletic Training Facility
Bowling Alley
Dancing School
Lodge or Private Club
Outdoor Commercial Recreation Enterprise (Except
Amusement Park)
Pool Hall
Private Indoor Recreational Development
Theater, Indoor

#### PERMITTED USES CONTINUED:

**Business - Retail Trade** 

Antique or Used Furniture Sales and Service

Appliance Sales and Service

Art and Craft Store and/or Studio

Bicycle Sales and Service

Building Material Sales (All Indoors Excluding

Concrete or Asphalt Mixing)

Clothing Store

Department Store

Drugstore

Electronic Sales and Service

**Florist** 

Hardware Store

Heating, Ventilating, Air Conditioning Sales and

Service

Jewelry Store

Monument Sales (Excludes Stone Cutting)

Music Store

Office Supplies/ Equipment Sales and Service

Pet Store

Photographic Studio and Equipment Sales and Service

Shoe Store

**Sporting Goods** 

Stationery, Gifts and Art Supplies

Tobacconist

Variety Store

Video Store

#### **Business - Vehicular Sales and Service**

Automobile Accessories (New)

Car Wash

#### Industrial

Electronics and Related Accessories - Applied

Research and Limited Manufacturing

#### **Public and Quasi-Public**

Church, Temple or Mosque

Hospital or Clinic

Institution of an Educational or Charitable Nature

Library, Museum or Gallery

Methadone Treatment Facility

Municipal or Government Building

Park

Police Station or Fire Station

Principle Use Parking Garage or Lot

University/ College

Utility Provider

#### Residential

Bed and Breakfast Inn

Bed and Breakfast, Owner Occupied

**Boarding or Rooming House** 

Dormitory

Dwelling, Community Living Facility, Category I,

Category II, and Category III

Dwelling, Duplex

Dwelling, Duplex (Extended Occupancy)

Dwelling, Home for Adjustment

Dwelling, Loft

Dwelling, Multifamily

Dwelling, Multiple-Unit Common-Lot-Line

Dwelling, Single Family

Dwelling, Single Family (Extended Occupancy)

Home for the Aged

Hotel or Motel

Nursing Home

#### **SPECIAL USES:**

#### **Business - Miscellaneous**

Mail Order Business (Greater than 10,000 square feet of gross floor area)

Shopping Center - Convenience

Shopping Center - General

#### PLANNED UNIT DEVELOPMENT USES:

#### **Business – Miscellaneous**

Commercial Planned Unit Development

Mixed-Use Planned Unit Development

#### **CONDITIONAL USES:**

#### Agriculture

Plant Nursery or Greenhouse

#### $\underline{Business-Transportation}$

Taxi Service

#### **Business - Miscellaneous**

Crematorium

Day Care Facility (Non-Home Based) Veterinary Hospital (Small Animal)

#### **CONDITIONAL USES CONTINUED:**

#### **Business – Vehicular Sales and Service**

Gasoline Station

#### **Public and Quasi-Public**

Nonprofit or Governmental, Educational and Research Agencies

Radio or Television Tower and Station

#### **Industrial**

Bookbinding

Confectionery Products Manufacturing and Packaging Engineering, Laboratory, Scientific and Research

Instruments Manufacturing

Motion Picture Production Studio

Printing and Publishing Plants for Newspapers, Periodicals, Books, Stationery, and Commercial

Printing

Surgical, Medical, Dental and Mortuary Instruments and Supplies Manufacturing

#### DEVELOPMENT REGULATIONS IN THE B-3U DISTRICT

ZONE	MIN LOT SIZE (square feet)	MIN AVERAGE WIDTH (in feet)	MAX HEIGHT (in feet)	MAX FAR	MIN OSR	MIN FRONT YARD (in feet)	MIN SIDE YARD (in feet)	MIN REAR YARD (in feet)
B-3U	6,000	60	None	4.00	0.10	15	5	5


FAR= FLOOR AREA RATIO OSR= OPEN SPACE RATIO

For more information on zoning in the City of Urbana call or visit:

#### City of Urbana

#### **Community Development Services Department**

400 South Vine Street, Urbana, Illinois 61801 (217) 384-2440 phone / (217) 384-2367 fax www.urbanaillinois.us





### Application for Zoning Map Amendment

Plan Commission

#### APPLICATION FEE ~ \$175.00

The Applicants are responsible for paying the cost of legal publication fees as well. The fees usually run from \$75.00 to \$125.00. The applicant is billed separately by the News-Gazette.

#### DO NOT WRITE IN THIS SPACE - FOR OFFICE USE ONLY

Date Request Filed 06/22/2012 Plan Case No. 2185-M-12
Fee Paid - Check No. 1273 Amount \$175.00 Date 06/22/2012 PLEASE PRINT OR TYPE THE FOLLOWING INFORMATION 1. APPLICANT CONTACT INFORMATION 217-359-8606 CELL Name of Applicant(s): HOWARD WAKELAND Phone: 217-367-8606 Home Address (street/city/state/zip code): 1811 A AMBER, URBANA, IL 61802 Email Address: HOWARD @ ADV FROMERTIES. COM Property interest of Applicant(s) (Owner, Contract Buyer, etc.): OWNER 2. OWNER INFORMATION Name of Owner(s): ADVANTAGE PROPERTIESLIC Phone: 217-344-0394 Address (street/city/state/zip code): 406 N LINCOLN, SUITE B, URBANA, IL 61801 ADVPROPERTIES.COM Is this property owned by a Land Trust? Yes No If yes, please attach a list of all individuals holding an interest in said Trust. 3. PROPERTY INFORMATION Location of Subject Site: LINGOLN THILL AND LINCOLN TCHURCH PIN # of Location: 91-21- 08-429-012 74R006H-022 Lot Size: 309 x 299 Current Zoning Designation: R 1 Proposed Zoning Designation: B 3 U VACANT & RESIDENCE

Proposed Land Use: COMMERCIAL

Current Land Use (vacant, residence, grocery, factory, etc:

	Present Comprehensive Plan Designation:
	How does this request conform to the Comprehensive Plan? / N REEEN.
	Legal Description: 2075 91-21-08-429-012 THRU 022 /N
	TEMPLETON ADDITON TO CITY OF URBBURG CHAMPAIGN
	COUNTY, FLLINOLS.
4.	CONSULTANT INFORMATION
	Name of Architect(s): NON & SELECTED YET Phone:
	Address (street/city/state/zip code):
	Email Address:
	Name of Engineers(s): HO WART WAKE LAND Phone:
	Address (street/city/state/zip code): 1811 A AMBER. VRBANA, IL 61802
	Email Address: HOWARD @ ADUPROFERTIES
	Name of Surveyor(s): Phone:
	Address (street/city/state/zip code):
	Email Address:
	Name of Professional Site Planner(s): NUME Phone:
	Address (street/city/state/zip code):
	Email Address:
	Name of Attorney(s): JENNY PARK Phone:
	Name of Attorney(s): JENNY PARK Phone:  MEYER CAPEL  Address (street/city/state/zip code): 306 W CHACH, CHAMPASEN, IL. 61826
	Email Address: WWW. MEYERCAMEL. COM.
5.	REASONS FOR MAP AMENDMENT:
	What error in the existing Zoning Map would be corrected by the Proposed Amendment?
	What once in the change many would be consecuted by the 2 topost a suscensive
	What changed or changing conditions warrant the approval of this Map Amendment?
	BUSINESS CHANGE IN THIS SECTION OF CITY
	OTHER ZONING CHANGES ALSO PROPOSEDIN THIS SECTION OF GIT
	Explain why the subject property is suitable for the proposed zoning.
	LOCATION OF MEDICAL & BUSNESS CHANGES
	LOUGHUNG OF THE COLL - DUSINESS CHITE-COLL

What other circumstances justify the zoning maj	amendment?
HIGHER LEVEL OF USE	
Time schedule for development (if applicable).	LONG TERM
Additional exhibits submitted by the petitioner.	
NOTE: If additional space is needed to accurately pages to the application.	answer any question, please attach extra
By submitting this application, you are granting perpenting a temporary yard sign announcing the pu	
CERTIFICATION BY THE APPLICANT	
I certify all the information contained in this applicate plan(s) submitted herewith are true to the best of my	knowledge and belief, and that I am either the
Howard Z Walland	6/20/12
Applicant's Signature	Date

#### PLEASE RETURN THIS FORM ONCE COMPLETED TO:

City of Urbana Community Development Department Services Planning Division 400 South Vine Street, Urbana, IL 61801

Phone: (217) 384-2440 Fax: (217) 384-2367

### REQUEST FOR REZONING OF THE TEMPLETON ADDITION TO THE CITY OF URBANA

This is a new request for zoning of an area which we proposed for rezoning several years ago (2008) and the city Planner (Lisa Karcher) recommended Approval then. We discontinued the request on the suggestion of the Plan Commission Chairman in the hope of maintaining a strong harmonious relationship with the city at that time. We have documentation of that action if the City needs it.

Advantage Properties, LLC owned by the Wakeland Family owns eight of the ten property parcels and 84% of the square footage in the Templeton Addition to Urbana. Of the other two lots one is owned by Viola Bradley who earlier had agreed to sell to us but has put off the sale because of personal problems. In a recent discussion she indicated continued support for rezoning.

This area of the city is continuing to have major changes. Carle foundation is in the process of completing a 10 story hospital addition. A new building has been built on the south west corner of University and Lincoln. We have built five new student service or apartment buildings within 2 blocks of University and Lincoln. Trammel Crow attempted to build a large new student residence near University and Lincoln but experienced finance problems. We turned down a Hotel Project on the south east corner of Lincoln and University because we anticipated a dip in US economy. There continues to be interest. We are now in negotiation with a potential development on the property being proposed for rezoning.

The Templeton Addition is recommended for Community Business to serve University population in the Comprehensive Plan. Attached is a copy of the Map used in our 2008 rezoning request.

	——-3/A	N. C.	703W7	÷	- <del></del>
•	<i>b5</i> , ⊈ ,	SL , 755		· · · · · · · · · · · · · · · · · · ·	109
EE		90E1 785	2010-1	29 75 7	#98 W
	3	3		roja Poja	8 3 14
	2 0	2 2		F 28	2.24
A :	. 29	8 000	2/5		%
#	250-				974
	. 8	810-8:	= noe	ेड्ड व्याह	F 78
				- Faran	
. 4	· 700-A	LIOTE.	E10.7	b10-b	
	<del> </del>	<del></del>		1/01 <del>-22</del>	
	: 2005 d	210-95 :	\$ 200-5	CON 300-	
			£5.		35
-	. 500-9.	510-5E :	6 6 6		
			000	1 005 S	
	- POO-L	710-78 :	55 1 01	il sin	
		<u> </u>	\$13 71	STAN STA	
	: E00-g	E10-EE :	567	5 771H	
			3 4 30	ु पुनि नर्द	
	600-6	\$ 37-012	200	1 8 1 3 3	
	7	,	252	20 5 5 5 5 5 5 5 5 5 5 5 5 5 5 5 5 5 5 5	
ĺ	100-01	110-18	96.20 14.001	500	
	\$ 100-01	90751	09 5	6. 8 6 5 KM	5
Ì	% 1S		L	HARVEY	0
				N 2710.YE	9
	\$ 620-11	610-DE =	\$ 010-1	920-9	
	9				<u> </u>
A P	: 300-61	310-62	= 600-8	50%	4: 4
Common of the Co	0-0,	35- 00	1 (	0.00	
	- 130-81	210-82	800-	810-3	<b>/</b> = 1
E		(0		§	E 19 3
	200-41	₹910-22	100-1	7 L10-L	
		3020	L00-		2 79 6
Ą	= 505-51	5.0.9%	900-9	•	V - CERTAGORIAN AND AND AND AND AND AND AND AND AND A
		5.0.92		0(4)	
	200-91	20-92	= 500-9	2 510-9	7 - 1
2				W	1
4	. E2071	500.47	= \$00-L	O 10-6	/ :
*	-	24.013		u v	3
7.	200-81	210-57	= E00-8	\$ 5.0°E	沙馬
£					13
4/	61	10-22 3	77200	Z 610-6	1 2 3 12 12
T.	1		I &	", Z	<u></u>
	20 02	010-12	1 2 0	1-01	2 05
1,	5.0EL		10 5 50E1	55451	22 16 24
-	<b>8</b> 741	·	3027 3	<i></i>	

WAKELAND PROPERTIES

O OTHER PROPERTIES

# PROPERTIESS INCLUDED IN THE REQUEST FOR ZONING CHANGE IN THE 700 BLOCK OF NORTH LINCOLN, URBANA KNOWN AS THE TEMPLETON SUBDIVISION ADDITION TO THE CITY OF URBANA

#### ZONING REQUEST SUBMITTED BY HOWARD WAKELAND

CITY ADDRESS	PROPERTY DESCRIPTION	SIZE .	OWNER
910 W. CHURCH	91-21-08-429-018	60 X 140.4	H. WAKELAND 1811 A AMBER, U
908 W. CHURCH	91-21-08-429-019	60 X 140.4	H. WAKELAND 1811 A AMBER, U
906 W. CHURCH	91-21-08-429-020	60 X 140,4	H. WAKELAND 1811 A AMBER, U
701 N. LINCOLN	91-21-08-429-022	86.4 X 129.2	H. WAKELAND 1811 A AMBER, U
705 N. LINCOLN	91-21-08-429-017.	66 X 309.3	H WAKELAND 1811 A AMBER, U
707 N. LINCOLN	91-21-08-429-016	59.4 X 93	H. WAKELAND 1811 A AMBER, U
903 W. HILL	91-21-08-429-015 Sales contract being p V Bradley to Wakela		VIOLA BRADLEY 903 W HILL, U
905 W. HILL	91-21-08-429-014	59.4 x 93	H. WAKELAND 1811 A AMBER, U
907 W. HILL	91-21-08-429-013	59.4 X 93	H. WAKELAND 1811 A AMBER, U
909 W.HILL	91-21-08-429-012	59.4 X 93	H. WAKELAND 18 11 A AMBER, U PURCHASE CONTRACT
703 N LINCOLN	91-21-08-429-021	54 x 129.2	JUDY CONERLY 502 E G H BAKER DR, U

### **Exhibit C: Future Land Use Map**



Residentia

Fairview A

**Promote community** business that can serve niversity population and nmediate neighborhood

Church St

llinois-American Vater Co.

Carle Hospita

Community **Business** 

Beautify Key Gateway Intersection

Determine best routing of trail when <u>rail to trail opportunity</u> occurs. Goal to serve



Plan Case: 2068-M-08

Petitioner: Howard Wakeland

Location: 701, 705 and 707 N. Lincoln Street; 903, 905 and 909 W. Hill

Street; and 906, 908 and 910 W. Church Street.

Description: Request to rezone the subject properties from R-2, Single-

Family Residential to B3-U, General Business University.

Prepared 5/06 by Community Development Services - Ikk

- 5. The 2005 Urbana Comprehensive Plan future land use map designates the properties as Community Business with a note that the area "promote community business that can serve the University population and immediate neighborhood". The proposed rezoning to the B-3U Zoning District would be consistent with the Comprehensive Plan.
- 6. The proposed rezoning appears to generally meet the LaSalle Case criteria.

#### **Options**

The Plan Commission has the following options for recommendations to the City Council regarding Plan Case 2068-M-08:

- 1. Forward this case to City Council with a recommendation for approval, or
- 2. Forward this case to City Council with a recommendation for denial.

#### Staff Recommendation

Based on the evidence presented in the discussion above, and without the benefit of considering additional evidence that may be presented at the public hearing staff recommends that the Plan Commission forward Plan Case No. 2068-M-08 to the Urlan City Council with a recommendation for APPROVAL.

Prepared by: 1

Lisa Karcher, Planner I

FROM 2008 REPORT

Attachments: Exhibit A: Location Map and Existing Land Use Map

Exhibit B: Existing Zoning Map Exhibit C: Future Land Use Map

Exhibit D: Photographs of Subject Properties

Exhibit E: Zoning Description Sheets (B-2, B3-U and CCD)

Exhibit F: Petition for Zoning Map Amendment

cc: Howard Wakeland 1811 A Amber Lane

Urbana, IL 61802

Viola Bradley 903 W. Hill Street Urbana, IL 61801

#### MINUTES OF A REGULAR MEETING

#### URBANA PLAN COMMISSION

#### **APPROVED**

**DATE:** May 22, 2008

TIME: 7:30 P.M.

**PLACE:** Urbana City Building

400 South Vine Street Urbana, IL 61801

**MEMBERS PRESENT:** Tyler Fitch, Ben Grosser, Michael Pollock, Bernadine Stake, Don

White

**MEMBERS EXCUSED:** Jane Burris, Lew Hopkins, Marilyn Upah-Bant, James Ward

**STAFF PRESENT:** Robert Myers, Planning Manager; Lisa Karcher, Planner II; Teri

Andel, Secretary

OTHERS PRESENT: Viola Bradley, Keon and Judy Conerly, Alvin Klein, Rob

Kowalski, Sarah McDougal, Bob Rasmus, Doretha Simmons,

Glenn Stanko, Howard Wakeland

#### **COMMUNICATIONS**

• Property Owner Preference Form submitted by Viola Bradley

#### **NEW PUBLIC HEARINGS**

Plan Case No. 2068-M-08: A request by Howard Wakeland to rezone properties located at 701, 705 and 707 North Lincoln Avenue; 903, 905 and 909 West Hill Street; and 906, 908 and 910 West Church Street from R-2, Single-Family Residential to B-3U, General Business – University Zoning District.

Lisa Karcher, Planner II, presented this case to the Plan Commission. Referring to Exhibit A (Location and Existing Land Use Map), she showed where the proposed properties are located in the City of Urbana. Howard Wakeland is the petitioner, and he owns eight of the nine properties. Viola Bradley owns the ninth property, and she has submitted a Property Owner Preference form, a copy of which was distributed to Commissioners prior before the meeting commenced.

Ms. Karcher described the land uses and zoning of the surrounding adjacent properties. Referring to Exhibit C (Future Land Use Map), she discussed how the request to rezone the

proposed properties relates to the 2005 Comprehensive Plan. She talked about how the petitioner proposes to redevelop the subject properties if the proposed rezoning request is approved. She also discussed the B-3U Zoning District requirements.

Ms. Karcher reviewed the La Salle National Bank criteria that pertain to the proposed rezoning request. She summarized staff findings, read the options of the Plan Commission and presented staff's recommendation, which was as follows:

Based on the evidence presented in the written staff report, and without the benefit of considering additional evidence that may be presented during the public hearing, staff recommended that the Plan Commission forward Plan Case No. 2068-M-08 to the Urbana City Council with a recommendation for approval.

Mr. Grosser asked what the screening requirements would be. Ms. Karcher explained that the Zoning Ordinance requires a fence on the side-yard property lines and a landscape buffer for the rear-yard property line. City staff held a discussion about what this would mean. Does it mean the neighbors' rear yards or the petitioner's rear yard property line? City staff has concluded that they would have to consider how it would impact the two existing properties, as well as the properties to the west, as the development plans are submitted. The City needs to consider the orientation of the development that would be proposed. In addition, when a parking area is immediately facing a residential district, additional screening would be required to shield the headlights from that residential neighborhood.

Mr. Grosser asked if the other B-3U zoned properties are all adjacent to the University of Illinois. Ms. Karcher referred to the Zoning Map. All of the existing B-3U zoning districts are located west of Lincoln Avenue and south of University Avenue.

Ms. Stake wondered how the petitioner could provide proper buffers because there are so many sides that would be up against the residential homes. Ms. Karcher responded that it would be hard to answer without first seeing the specific development proposal. Her understanding is that development of the property would happen over a period of time, so the type of buffering/screening will depend upon what is developed and when, and whether or not Mr. Wakeland would also eventually own the adjacent properties.

Ms. Stake noticed that there are quite a number of beautiful trees. She inquired as to whether or not they would have to be removed. Ms. Karcher explained that the City does not currently have a tree preservation ordinance in place for private property. The City does have requirements for street trees. If a developer needs to remove any street trees in order to develop a property, then he/she is required to replace the trees.

Chair Pollock questioned whether Carle has any plans to redevelop the residential lots that they own directly across Lincoln Avenue from the proposed properties. Ms. Karcher stated that Carle is in the process of updating their 1995 Master Plan. City staff has been able to review their preliminary plans. In these, the area to the north of the new Carle Spinal Clinic has been designated as an expansion area for the next three to five years.

Chair Pollock commented that the intimation in this case is that the development would be built so that the higher intensity uses would be along Lincoln Avenue and the lower intensity uses towards the inside of the development that abuts on the adjacent residential properties. However, isn't it true that if it the properties are rezoned to B-3U, then the petitioner could build pretty intense uses elsewhere on the property? Ms. Karcher said that is correct.

Chair Pollock wondered if the City has made arrangements for how they are going to acquire the land necessary to expand Lincoln Avenue. Ms. Karcher replied that the City's Public Works Department has been working on this for several months. She has the understanding that Public Works is planning to move forward on this project this year.

Chair Pollock inquired as to whether Mr. Wakeland owns all of the property in the proposed block that fronts onto Lincoln Avenue. Ms. Karcher said no. There is one property not owned by him on that frontage.

With no further questions for City staff, Chair Pollock opened the public hearing up for public input and testimony.

Howard Wakeland, petitioner, and Glenn Stanko, attorney for the petitioner, approached the Plan Commission to speak in favor of and to answer any questions that the Plan Commission may have. Mr. Stanko commented that the written staff memo and the comments made by Ms. Karcher covered their request thoroughly. Therefore, he does not have much more to add.

The most significant point is that the B-3U Zoning District is consistent with the 2005 Comprehensive Plan. The Plan specifically states, "Promote community business that can serve University population and immediate neighborhood". Mr. Wakeland's plans include moving an eight-unit apartment building up on the proposed properties. He plans to construct a building that he would use for maintaining his apartments and rental houses, many of which lie south of University Avenue. He also plans to use part of the building as an office and hopes to build an upscale restaurant that would ideally front on Lincoln Avenue. Most of his apartment buildings and rental houses are generally occupied by University of Illinois students as would the eight-unit apartment building he plans to move to the proposed location. So, what he plans to do with the proposed properties would benefit the University, and it would be consistent with the B-3U Zoning District.

Lincoln Avenue is a major north-south thoroughfare in the City of Urbana. It is an entrance to the University of Illinois campus from Interstate 74 and University Avenue. The Comprehensive Plan contemplates business development along the corridor.

There is to be a seven-foot widening of Lincoln Avenue along the west side. Mr. Wakeland has already agreed with the City of Urbana to dedicate the seven feet of the four properties that he owns that fronts on Lincoln Avenue. There is also a traffic light that is to be installed at the intersection of Lincoln Avenue and Church Street.

The LaSalle National Bank criteria were discussed in the written staff report and mentioned in the staff presentation given by Ms. Karcher. Mr. Stanko reiterated that there is Industrial zoning immediately to the south of the proposed properties where the Illinois-American Water Company is located. There is business zoning across Hill Street to the north along Lincoln Avenue. There is MIC (Medical Institutional Campus) zoning where the Spine Institute is located. Carle continues to acquire land north along University Avenue and would probably own the properties east of the proposed properties. He assumed those properties would eventually be rezoned to MIC as well. Therefore, the surrounding zoning and uses are consistent with the B-3U Zoning District and the 2005 Comprehensive Plan.

Mr. Stanko talked about screening the proposed properties. He pointed out that Mr. Wakeland fully intends to comply with all screening requirements. Screening is really not an issue on the south side, because it borders the water company. Screening will be required more on the west side and some to the north. The east side of the proposed properties already fronts on Lincoln Avenue.

He asked the Plan Commission to support the redevelopment of the proposed area by granting the rezoning petition.

Mr. Fitch wondered how the layout of the buildings would be. He figured that the maintenance building would go in the southwest corner of the area. Where would the apartment building, the office and the commercial building be placed? Mr. Stanko answered that Mr. Wakeland is thinking about placing the maintenance building in the southwest corner of the property and maybe the apartment building to the east of it. If there are concerns and the City would rather have the apartment building serve as a buffer between the other planned businesses and the existing residential neighborhood, then Mr. Wakeland is flexible. Mr. Wakeland stated that the most likely place for the restaurant would be in the middle fronting on Lincoln Avenue. This might change if he can persuade the property owners that own the two properties in this area to sell those properties to him. He mentioned that he has one offer out, but he has not heard any response back as of yet.

Ms. Stake asked how the petitioner would buffer the two residential properties not owned by Mr. Wakeland. Mr. Wakeland stated that he would buffer whatever needs to be buffered. He mentioned that he would pursue the paving of Church Street over to the end of his property.

Chair Pollock questioned who Mr. Wakeland anticipated paying for the repavement of Church Street. Mr. Wakeland assumed it would be a joint venture between the City of Urbana and himself.

Mr. Stanko stated that Exhibit A is easier to use to determine the amount of buffering that would need to be done. There is virtually nothing on the south side to buffer. It is either vacant or the water company towers start. Hill Street is to the north and Lincoln Avenue is to the east, so the buffering requirements do not apply either place. Essentially, they would only need to buffer to the west, where the residential housing subdivision is located. Ms. Karcher stated that would be the case if Mr. Wakeland owned all of the properties in the area, but since he does not own two of the properties, he would need to buffer around these two properties. Mr. Stanko assumed that until Mr. Wakeland acquires those two properties, it would limit how he can develop the other properties in the tract.

Ms. Stake inquired as to whether Mr. Wakeland planned to keep the trees. Mr. Wakeland said he would try to keep the trees as much as they possible can.

Ms. Stake stated that a maintenance and storage structure is not permitted in the B-3U Zoning District under conditional use permit or special use permit. So, a storage area is not really what the City wants anyhow. The City wants the land to be used as the Comprehensive Plan calls for.

Ms. Karcher responded that when the City staff reviewed the petition for rezoning the proposed properties. They determined that the maintenance and storage structure is related to his rental property business. Once he moves his business office to the proposed area, the maintenance and storage structure will technically be considered an accessory use to his business. However, if he wanted to construct a maintenance or storage building for some miscellaneous use, then it would not be permitted by right. Mr. Stanko assured City staff and the Plan Commission that Mr. Wakeland's intended use is for his rental property business. Ms. Stake responded that the Comprehensive Plan calls for commercial areas, so that we would strengthen the City's tax base, and a maintenance/storage building does not do that. Therefore, it does not follow the Comprehensive Plan Goal 25.0.

Mr. Grosser wondered if there was anything about the B-2, Neighborhood Business – Arterial Zoning District, that would not support what the petitioner is planning for the proposed area. Why B-3U instead of B-2? Mr. Wakeland replied that they chose B-3U because the Comprehensive Plan talks about promoting community business to serve the University population and the immediate neighborhood. The B-3U Zoning District was created for this same purpose.

Mr. Grosser questioned what Mr. Wakeland meant by being flexible. What is it that Mr. Wakeland feels he could do in the B-3U Zoning District that he cannot do in the B-2 Zoning District? Mr. Wakeland stated that he has had experience building in the B-3U Zoning District, and it turned out to be successful. He has not had that much experience with the B-2 Zoning District.

Mr. Grosser inquired as to whether Mr. Wakeland had any B-2 zoned properties. Mr. Wakeland stated that he used to own some properties that were zoned for neighborhood business. The City has changed the zoning of some of the properties so now he is not sure what they are zoned. Ms. Karcher explained that Mr. Wakeland is talking about his property at the English Hedgerow. The front part along Lincoln Avenue is zoned B-3, General Business, but directly to the south, the properties are zoned B-2.

Ms. Stake wondered how big of a maintenance/storage structure could Mr. Wakeland build. Ms. Karcher answered that he would have to follow the setback, open space (OSR) and floor area ratio (FAR) requirements. This decision would be made once he submits development plans for the proposed area. Sometimes when an entire area is developed, the City applies the standards to the entire area. However, if he develops the area piece by piece, then the standards would be applied to the piece of area he is developing at that time. She noted that FAR means the amount of building square footage to the size of the lot. The FAR would dictate the size of the maintenance/storage building. It is hard to answer this question, because City staff does not know how he is going to develop the property at this time.

Ms. Stake commented that there are some places where only one accessory structure is allowed per house. Surely, Mr. Wakeland would not have just one accessory building for the entire area.

Ms. Stanko understands that the Plan Commission is always interested in what someone plans to do with their property. However, in technical terms, they are talking about a map amendment that would allow the range of uses that are allowed in a B-3U Zoning District. The details for a more specific use are required and reviewed when the petitioner applies for building permits to ensure that the use is allowed and complies with the Zoning Ordinance along with any other requirements. Chair Pollock said that is correct. The job of the Plan Commission is to take a look at all of the proposed properties and decide if the B-3U Zoning District is an appropriate zoning designation for these properties. The Plan Commission does not get to say that they will recommend approval if a property owner develops it in a certain way. So, either a property is appropriate for the zoning or it is not.

Ms. Stake remarked that they must understand what she says, because she is trying to get at something that is the legal way of making a decision regarding the zoning. Ms. Karcher gave the example of the Atkins development on South Windsor Road. The Atkins Group developed a large chunk of property that is zoned B-3. They have Milos Restaurant and some strip centers. Some of the development are outlots, and the City applied standards for individual lots. Some of the development is owned by the Atkins Group, and the City applied regulations for larger lots. It develops in the same way; just differently based on the developer and how they divide the lots. Ms. Stake commented that this is not exactly what she wanted to know.

Robert Myers, Planning Manager, noted that Mr. Wakeland currently has his office and maintenance facility just south of University Avenue in what is zoned B-3. He does not have any reason to believe that his current facility is out of zoning compliance in the B-3 zone, and if he would move that particular office and maintenance facility to a new location zoned B-3U, then there is no reason to believe that the use would be out of compliance.

Ms. Stake stated that it is not very clear as to how it all works. Chair Pollock added that the petitioner is not required to provide a site plan with a rezoning request. Ms. Stake agreed that he does not, but the Plan Commission has the responsibility to have the rules so they can understand them. Ms. Karcher said that it is important to note Ms. Stake's concern over the maintenance, but she did not believe that Mr. Wakeland would want to build a large maintenance/storage structure that essentially takes away his ability to develop other buildings. So, in this aspect, the Plan Commission needs to look at the properties as a whole.

Mr. Grosser sees the maintenance facility as being similar to a garage. It would be an auxiliary use to the office use. City staff would review the building plans and could refuse to allow Mr. Wakeland to build a large garage. Mr. Stanko remarked that this is a risk that Mr. Wakeland has if he gets the zoning and comes in with a plan that City staff feels does not fit, then he will not be able to construct it. He has to construct something that is permissible under the Zoning Ordinance.

Chair Pollock commented that the Plan Commission is concerned about not seeing a site plan because he has never seen a layout like this where they would be developing around properties. He asked if Mr. Wakeland has a contract to buy 903 West Hill Street. Mr. Wakeland said no.

Chair Pollock then asked why it is part of the proposed rezoning and the other two properties that Mr. Wakeland does not own are not part of the request to rezone. Mr. Stanko responded that those two property owners have not indicated that they are in agreement of the proposed rezoning. One of the two property owners is against the petition. They cannot reach the second property owner.

Chair Pollock wondered if Mr. Wakeland had any concerns that the highest and best use of developing the proposed properties would not be achieved until those two properties are part of the parcel. With the one property sitting right in the middle of the stretch along Lincoln Avenue, it might really limit what Mr. Wakeland could do with the property. If Mr. Wakeland needs those two properties in order to build the parcel out to the best use, then is he jumping the gun on the rezoning? Mr. Wakeland said no. There is no guarantee that he will be able to purchase the properties. The bottom line is that there is a lot of developmental area there that he can do something with. He is willing to take the chance that he can redevelop the parcel without those two properties.

Chair Pollock asked if Mr. Wakeland understood that he would have to screen three sides of each of those two properties. Mr. Wakeland replied yes. Chair Pollock commented that he could potentially have, if this case is approved, a very large commercial structure immediately next to two residential structures, which generally speaking is not looked favorably upon. Having a high intense use next to a residential use is not something that the City searches for. He looks at having those two properties outside the proposed development as being troublesome. Mr. Stanko responded by saying that the Plan Commission might want to look at where the two properties are located in the parcel. The one that fronts on Lincoln Avenue will be diagonally across the street from the Carle Spine Institute. It will be directly across the street if Carle develops the area to the north of the Carle Spine Institute. The second property located on Hill Street is not too far away from parcels already zoned as business use at the northwest corner of Lincoln Avenue and Hill Street. To some extent, those properties are already exposed to the type of uses that would be constructed on Mr. Wakeland's property.

Keon Conerly, 703 North Lincoln Avenue, expressed several concerns that he has with the proposed rezoning. He is aware that the City contacting the property owners along Lincoln Avenue to acquire land to widen the street. Because of the seven feet being taken away from the property, it adds additional stress to the property for the property owner. When the City acquires the seven feet in front of 703 North Lincoln Avenue, it could potentially create problems for entering the property.

The lots at 701 and 705 North Lincoln Avenue both have very small square footage. Placing any type of structure other than a single family residential home would be harmful to the living style and existing living quarters there. Because of all the unknowns of what would actually be constructed on the proposed properties, it creates a lot of concerns for him. They feel that sound, pedestrian traffic, vehicle traffic and potential pedestrian damage to personal property at 703 North Lincoln Avenue are all potential problems.

Mr. Conerly stated that in reviewing the documents sent to him, he noticed that there is no limit to the height of the future facilities that could be built if the rezoning is approved. Ms. Karcher commented that there is no height limit in the B-3U zoning district; however, the height would be restricted by the footprint of the building and the FAR regulation. Chair Pollock responded by saying that Mr. Wakeland could still possibly build a tall building. Ms. Karcher said yes.

Mr. Conerly feels that this is a concern. Without knowing exactly what type of facility or building would be constructed, it could be a real concern of anyone occupying the residential home at 703 North Lincoln Avenue. He also noticed that there is a height restriction in the B-2 Zoning District. As a result, he asked why the petitioner is requesting a B-3U zoning rather than B-2.

He expressed concern about the storage facility being constructed close to the residential properties. He feels it would create a lot of traffic flowing through the residential area. They are also concerned about how the land would be maintained even though there would be some type of fencing or other means of screening placed around the residential properties. As a result of the concerns he mentioned, he recommended that the Plan Commission vote to send a recommendation to the Urbana City Council for denial.

Mr. Fitch wondered about the expansion of Lincoln Avenue. Is it seven feet from the existing curb? If so, it would shorten the yard to the other side of the sidewalk, correct? Mr. Conerly said that is correct. The City would move and replace the sidewalk seven feet from where it is now. Mr. Fitch asked if it would affect the two trees in the front yard. Mr. Conerly said it would be very close. This is another concern of theirs that they have discussed with the City staff. He mentioned that the seven feet has not been finalized between the property owner and the City of Urbana because of those trees.

Mr. Myers asked Mr. Conerly if he had opinion or feeling about B-2 zoning specifically. Mr. Conerly said he had not formed an opinion about it. He was merely reading the information about it in the packet and noticed that there is a height requirement and square footage requirement in the B-2 Zoning District. Not that they would be in favor of the proposed area being rezoned to B-2, it just seems that it would be a lesser impact on their property.

Doretha Simmons, owner of 907 West Hill Street, stated that a family currently resides on her property. It has been designated as a Section 8 housing unit and has passed their inspections without any complications. She mentioned that she has owned the property for about 30 years now. It has been a great place to raise children, and it affords a family an opportunity to access a neighborhood school. She has kept the home to allow for affordable housing for a single-family.

She commented that Mr. Wakeland has been a good neighbor as he has purchased properties in the Hill Street area. He has done a lot to improve the quality of the street. He has been forth right, a statesman and a gentleman.

She understands that expansion and change is coming to this corner of the City. She does not understand what Mr. Wakeland has planned for the proposed properties in the future. This is why she is concerned and opposes the rezoning request. She is uneasy about what how Mr.

Wakeland's plans will impact the residential homes. She came to the public hearing to find out more information about his plans. She is still opposed to the rezoning request until she sees his development plans and can make a better informed decision.

Viola Bradley, of 903 West Hill Street, said that she has spoken with Mr. Wakeland several times. She is not opposed to the rezoning; however, she has a problem with large buildings being constructed on the properties. She had explained to Mr. Wakeland during their conversations that she did not want anything constructed behind her property that would obstruct her view. If Mr. Wakeland constructs something that will be good for the neighborhood, then she does not oppose his plans. She currently has no intentions of selling her home.

Mr. Grosser asked if she is still in favor of rezoning her property. Ms. Bradley believes that the only thing that rezoning her property is going to do is make it more valuable.

Mr. Grosser inquired about how she felt about the rezoning of the properties around her that Mr. Wakeland owns. Ms. Bradley stated that she is opposed to rezoning the property to the east of her at 707 North Lincoln Avenue because it is on the side of her. The other properties are located behind her property. She is not opposed to the properties behind her being rezoned as long as Mr. Wakeland constructs something that is compatible with the neighborhood. Chair Pollock understood her to say the there are some ways in which the proposed rezoning would allow a redevelopment that would be okay with her, and there may be some ways that it may allow a redevelopment that would not be okay with her. Ms. Bradley answered that is correct.

Mr. Stanko re-approached the Plan Commission to address some of the comments made by members of the audience. He began by saying that the Simmons and the Conerly properties are rental properties. He believes the only owner-occupied home is Ms. Bradley's home. He understands the neighbors' concern about what might be developed next door to them in how a future development would be buffered from their properties and what impact it would have on them.

The City's Comprehensive Plan states what they believe the area should be used as, which is business/commercial. Sometimes business commercial developments happen in stages, and they only need to look at Carle Foundation Hospital as proof of that. Here we are talking about one particular tract, and it may have to be developed in stages as well, because arguably one or two property owners are not interested in selling their properties and are opposed to the business/commercial development possibilities. This limits the development opportunity for Mr. Wakeland. He would then have to develop the parcel as he possibly could in the configuration that he is.

Mr. Wakeland could currently move the 8-unit apartment building to the proposed parcel and construct the office and maintenance buildings. He feels if it meets the Comprehensive Plan, then it would not be unreasonable to move forward in the configuration that it is. The person who is left hanging out there is really Mr. Wakeland. He is the one whose opportunities are limited. Eventually maybe Mr. Wakeland will be able to purchase the remaining three properties and fully develop the property. The development is not all going to happen overnight anyway. Mr. Wakeland plans to continue to rent out some of the properties as residential homes until he gets to the point where he can do what he wants to do.

Mr. Wakeland mentioned that he has tried to keep the neighbors informed about what they were going to do. He tried to use zero coercive action in terms of convincing the neighbors of what they should do. They are good people and he treasures them.

Mr. Grosser wondered if Mr. Wakeland would be opposed to rezoning the proposed parcels to B-2 instead of B-3U. Mr. Wakeland replied that he would prefer B-3U simply because he knows the requirements of the B-3U Zoning District.

Mr. Stanko inquired as to whether the Plan Commission could change the request for rezoning from B-3U to B-2. Chair Pollock said no. The petition is for rezoning the proposed parcels to B-3U, and that is what the Plan Commission needs to decide whether it is an appropriate zoning district for this area and make a recommendation to the Urbana City Council.

Mr. Conerly pointed out that 703 North Lincoln Avenue is not a rental property. It is family owned. At this time he does not foresee the family selling the property to Mr. Wakeland or any other buyer. Mr. Wakeland has approached the family several times about purchasing the property. They have had several family issues so selling the home is not a top priority. Yet at the same time, they understand that he has a business to run and that this is a top priority for him.

The family wonders if it is unreasonable for Mr. Wakeland to wait until he acquires all the missing pieces to the puzzle. It is hard for the residents living in the homes to picture what their quality of life is going to look like after some type of buildings get constructed on the proposed site. It is a scary thought which is why they are opposed to the rezoning request.

With no further questions or comments, Chair Pollock closed the public input portion of the hearing. He then opened the hearing up for Plan Commission discussion and motion(s).

Ms. Stake understands that the Comprehensive Plan calls for business and commercial to be developed on the proposed parcels and that there already some businesses located in the neighborhood. However, she does not feel that it should be zoned B-3U, which allows buildings that are too tall and too large to fit in with the existing residential structures in the neighborhood. There are other ways to allow business on the proposed site without having as much of an impact as the B-3U.

Mr. Grosser stated that he appreciates any time a developer comes to the City and wants to develop property in a manner that is generally consistent with the Comprehensive Plan. There is a lot of vacant land in the proposed area that could clearly be utilized by Mr. Wakeland's current business. However, he is not quite convinced that the B-3U Zoning District is the best option for the property. When comparing the B-3U Zoning District to the B-2 Zoning District, the primary differences is that the B-3U Zoning District allows night time businesses in addition to daytime operations, such as taverns, liquor stores and nightclubs, etc. The B-2 Zoning District does not permit these types of uses.

Although on Lincoln Avenue it doesn't matter so much about the types of uses, it does matter to the Conerly family, Ms. Simmons, and Ms. Bradley, because it would back up to their properties and surround them on three sides. Regardless, the choice is not what Mr. Wakeland intends to

build or what they think might happen, it is what could happen if they change the zoning and the property is all sold tomorrow. He is a little conflicted. Clearly this area is going to become a business use in the long run. He does not like the current configuration, but at the same time he does not see Mr. Wakeland or any other developer constructing a large building until the three remaining properties are owned by the developer.

Mr. White moved that the Plan Commission forward Plan Case No. 2068-M-08 to the Urbana City Council with a recommendation for approval. Chair Pollock seconded the motion for purposes of discussion.

Ms. Stake believes that if Mr. Wakeland starts construction of the proposed uses, then the property values of the three remaining residential properties will decrease, because no one will want to live there.

Mr. Fitch thought that at some point he could support the motion, but not at the present time. He does not feel it is the right thing to do because the three residential properties would be surrounded on three sides by the B-3U Zoning District.

Chair Pollock commented that he has no doubt that Mr. Wakeland has the best interest of the neighbors in mind. He has never heard anything negative about him as a land owner or property owner from his neighbors. The fact of Mr. Wakeland's uncertainty about what might happen on this property and the fact that the B-3U Zoning District can allow a massive development with an intense use on top of the three residential dwellings makes him wonder if this is the proper zoning at this time. Mr. Wakeland is not required to provide a Site Plan for a rezoning request, but as a Plan Commissioner it is his responsibility to help protect the neighborhood. At this point he would feel more comfortable looking at this type of proposal further down the road when it is a little clearer that there will be less possible negative impact on directly adjoining neighbors.

Mr. Grosser stated that if the rezoning request was for a B-2 Zoning District rather than a B-3U then he would be more supportive of the request.

Roll call on the motion was as follows:

Mr. Fitch - No Mr. Grosser - No Mr. Pollock - No Ms. Stake - No Mr. White - Yes

The motion failed by a vote of 1-4.

Mr. Grosser moved that the Plan Commission recommend to the Urbana City Council to suggest to the petitioner to bring the proposal back with a change to B-2 zoning. The motion died due to lack of a second.

Mr. Fitch moved that the Plan Commission forward Plan Case No. 2068-M-08 to the Urbana City Council with a recommendation to deny. Ms. Stake seconded the motion.

Mr. Fitch reiterated that he feels this may be the best use of the proposed site but just not at this time.

Chair Pollock commented that he is not fully comfortable with this motion either. However, he feels it is the best possibility at this particular time. He respects the developer's intent to do something constructive with these properties. He understands that short of a commercial designation, there are very severe limits to what can be done with the property, but they also have to consider what can be done if they approve the rezoning request. In the unfortunate event that something happens to Mr. Wakeland or he decides to sell the properties, there are developments allowed in a B-3U Zoning District that would have a severe negative affect on the residential neighbors.

Roll call on the motion was as follows:

Mr. Fitch	-	Yes	Mr. Grosser	-	No
Mr. Pollock	-	Yes	Ms. Stake	-	Yes
Mr. White	_	No			

The motion was passed by a vote of 3-2. Mr. Myers noted that this case is scheduled to go before the City Council on June 2, 2008.